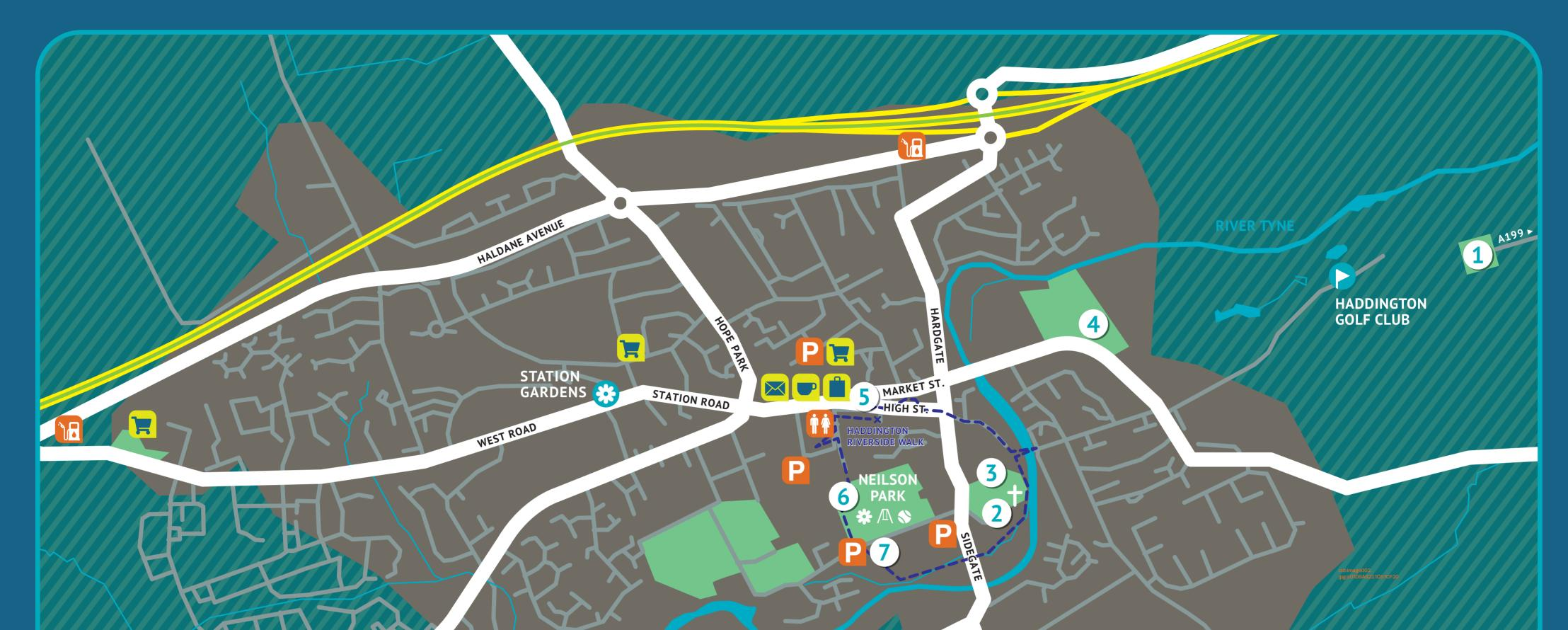


## HADDINGTON TOWN MAP



500m (approx 6 minute walk)

## KEY





NORTH





Play park

## Information

Food & Drink

swimming 🛃

Golf Course




\*\*

Shopping

Tennis

Gardens



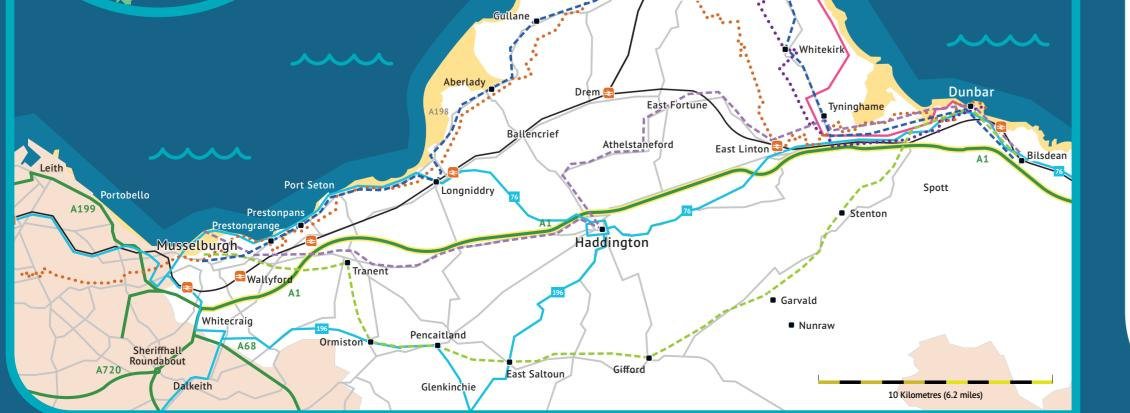


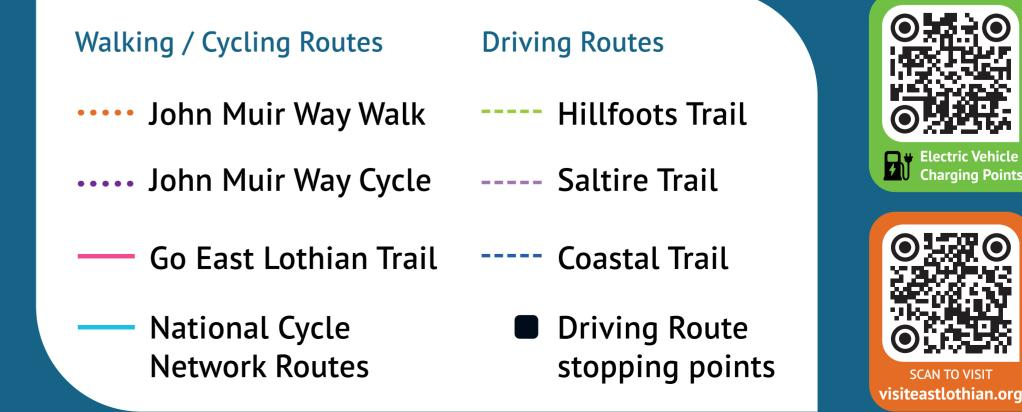
- **Amisfield Walled Garden** St Mary's Church 3
  - St Mary's Pleasance Garden 😵
- Skatepark **4**
- John Gray Centre library, 5) museum & archive 💷 🚹 🚥
- Neilson Park 🛭 😵 🔼 6
- Aubigny Sports Centre 🏼 🍛 📎 7)











© East Lothian Council. All rights reserved. No part of this publication may be reproduced, distributed, or transmitted in any form or by any means, including photocopying, recording, or other electronic or mechanical methods, without the prior written permission of East Lothian Council.